

Project related to enhanced navigation Norwegian Coastal Administration

Senioradvisor Tommy Haugsnes

Vi tar ansvar for sjøvegen

The Norwegian Coastal Administration

- A national agency for safety at sea, and emergency preparedness against acute pollution.
- Advisor and executive agency under the Ministry of Transport and Communications.
- Meet the needs of shipping –
 provide an efficient,
 environmentally friendly and
 predictable transport alternative.



Director General Kirsti Lovise Slotsvik (Railway Directorate 5/3)



Overall goals and responsibility

- Promote safe and efficient seaways included maritime infrastructure
- Ensure sufficient width and depth in the fairway.
- Prevent marine accidents and acute pollution.
 - Pilot service
 - PEC
 - VTS

VISION:


To make our coast and waters the safest and cleanest in the world.

Vi tar ansvar for sjøvegen

KYSTVERKET

Information and Reporting Services


- Map service (Kystinfo)
- Navigational warnings (NAVCO)
- Radio navigation (DGPS)
- Long-Range Identification and Tracking (LRIT)
- SafeSeaNet Norway Ship reporting system
- Wave and Current notifications
 - Open web solution barentswatch

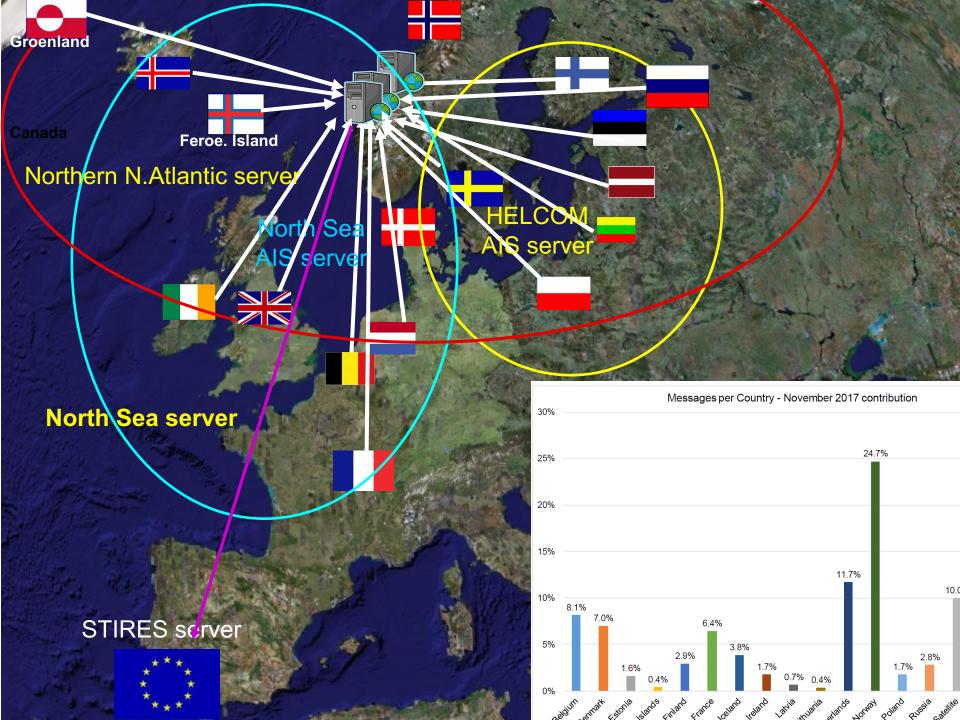




AIS – Automatic Identification System

- Ground- and satellite based
- 50 ground based stations covers coastal areas
- Planned 9 ground stations at Spitsbergen
- AISSat-1, AISat-2, 3-failed
- NORSAT 1 and 2 launched 2017 with VDES
- Inter-agency cooperation SAR, police, customs, fisheries





International work

- Participates in a number of international forums.
- Contributes to the development of policies and framework for safety at sea and maritime transport.
- Promotes Norwegian competence on maritime issues.
- Main cooperating partners:
 - International Maritime Organization
 - IALA (International Association of Marine Aids to Navigation and Lighthouse Authorities)
 - European Maritime Safety Agency
 - EU/EEA
 - BPAC (The Baltic Pilotage Authorities Commission)
 - PIANC (Permanent International Association of Navigation Congresses)
 - IAPH (International Association of Ports and Harbours)









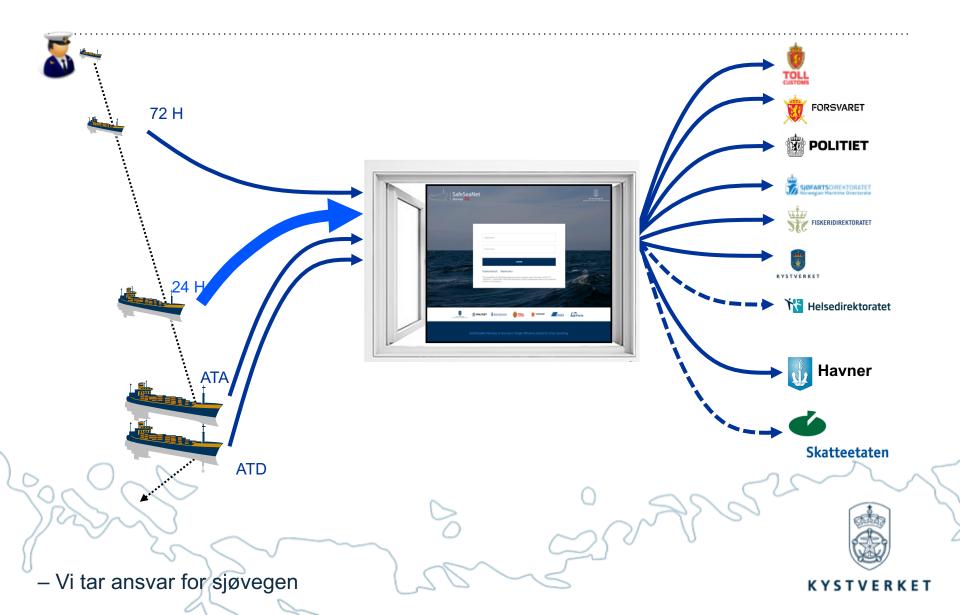




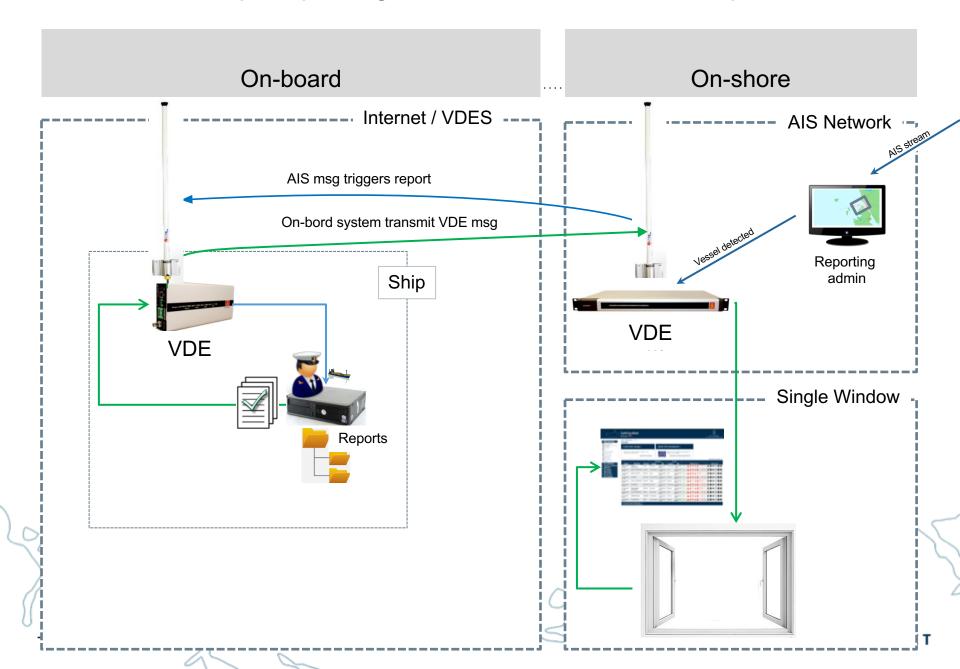
Areas for research and development

- ITS (Intelligent Transport Systems)
 - Communication between systems on board and ashore
 - Holistic, automatisation
 - ITS Norway forum for inter-agency cooperation (rail, road, sea, air transport)
- e-navigation
 - IMO initiative, SIP(Strategy Implementation Plan) coordinated by Norway 2016-2019
 - Provide needed information, in electronic format, to a ship's bridge team to enhance the safety and efficiency of marine navigation.
 - Simplify the exchange of information between systems on board and between ships, and on shore.

SafeSeaNet-Single Window



Automatic Ship Reporting – Testbed Generic Concept



Automatic Reporting, Singapore

- **Singapore** February 2017
 - 2nd generation HW/SW/concept
 - VDES and mobile communication
 - Ship²Shore

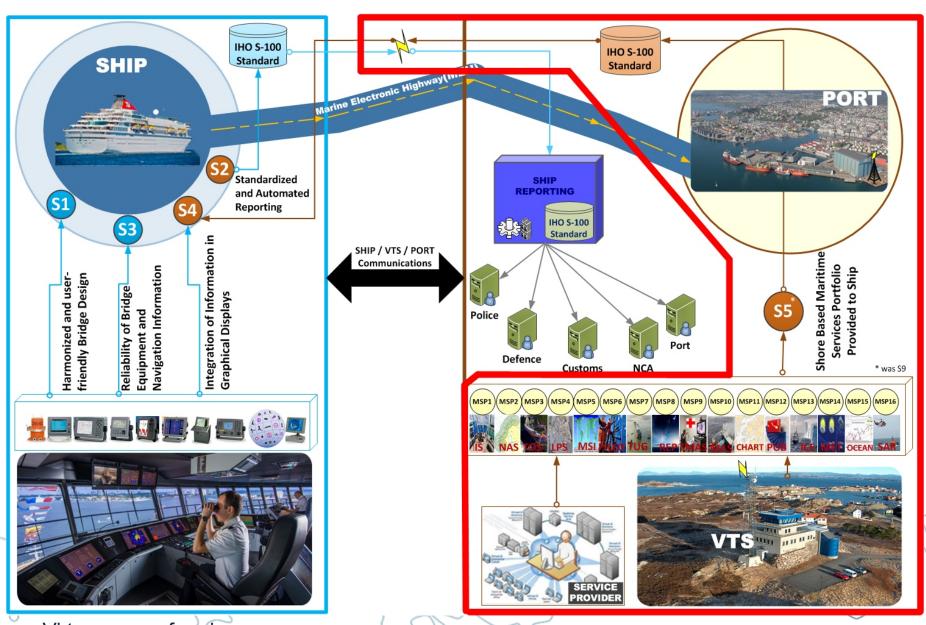








e-navigation Concept



– Vi tar ansvar for sjøvegen

KYSTVERKET




Operational context live test beds

- 300 vessels
- 13 ports
- 7 shore centres

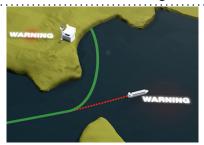


Sevices to be tested in STM

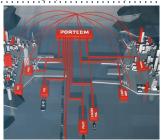
Route exchange ship-ship



Enhanced Monitoring



Port Collaborative Decision Making (PortCDM)



Winter Navigation



Search and Rescue(SAR)



Route Optimisation

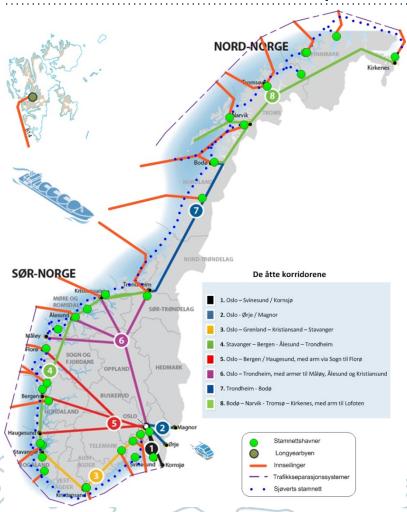








Effective multimodal transport



Sharing and reuse of digital information



Figur 1. OPENBRIDGE skal muliggjøre kostnadseffektive brukervennlige multi-leverandør brosystemer.

Increased threats to security and crime







Hackers

Pirates



Economic espionage/attacks



Vi tar ansvar for sjøvegen

Why is our work important?

- Norway has the second longest coastline in the world.
- Around 80% of Norway's population lives less than 10 kilometres from the coast.
- Around 70% of imported goods (measured by weight) arrive by ship.
- Around 35% of all domestic cargo transport (measured by weight) is transported by ship.
- There are around 120 000 commercial ship movements with pilots or PECs per year.
- There are approximately 600,000 leisure boats along our coast.
- Norway's most important industries operate in coastal and maritime areas within oil, gas, fishing and aquaculture.
- Tourists want to see clean and beautiful fjords



Trends in maritime tourism

Some decades ago

Today



Cruise ships are bigger New destination





TAKK FOR OPPMERKSOMHETEN

www.kystverket.no

